PAMIs for cholera elimination



Introduction



PAMIs for cholera elimination



Course overview

Who is this course for?

Technical professionals

Directly involved in PAMI identification for cholera elimination (e.g., epidemiologists, data managers, workshop facilitators, report writers, etc)

3

What will you learn?

- Method and steps to identify PAMIs for elimination
- **■** What the "vulnerability index" is
- **■** How to prepare the data
- How to use the PAMI Excel tool
- Objectives and recommended format of the stakeholder validation
- How to document PAMI identification and request a review

What are the modules?



25'

Module 1

Method

20'

Module 2
Data
preparation

15'

Module 3

PAMI

Excel tool

15′

Module 4

Stakeholder validation

10'

Module 5

Document
8 Review

When to take this course?

Completing the GTFCC online course Identification of PAMIs is a prerequisite



https://tinyurl.com/coursePAMIintro

How to navigate this course?

Take this course at your own pace

or

- You can take the entire course at once
- You can take the different modules at different times
 as PAMI identification progress in your country

Get ready for the course

Before starting the course, download the following material



at https://tinyurl.com/PAMIelimination

GTFCC method


CHOLERA CONTROL

Identification of Priority Areas for Multisectoral Interventions (PAMIs) for cholera elimination

> Guidance Document 2023




PAMI Excel tool



User guide



Data model



Template report



- Information on NCP status and targets (past, current, and future) in the country
 Concise description of the cholera epidemiological situation in the country and
- control efforts in recent years (up to last 10 plant)

 Concine description of cholers, surveillance system
- Concae description of cholors learning sheating:

 Justification for using the method "FAMIs for cholors elementum" (i.e. provide partianting of NCP operational geographic units with confirmed cholors purificially seen the part five year).
- II. Kethods
- * Suportry Internation
- Administrative level of NCP operational geographic units










Get additional support



For any question or for technical assistance to identify PAMIs, contact the GTFCC Secretariat

GTFCCsecretariat@who.int

